
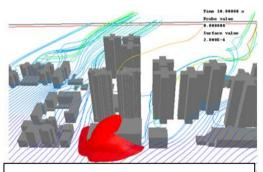


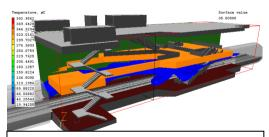
Flow around buildings



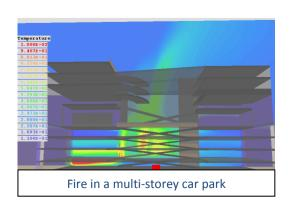
Flow around buildings



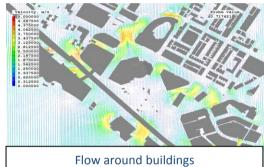
Pollution spread around buildings




Fire in an underground railway station

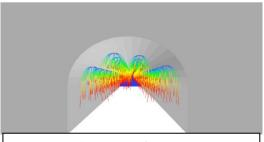


Flow around buildings

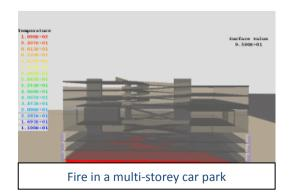




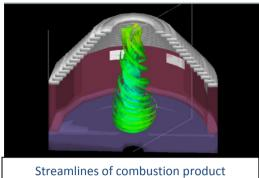
Pollution spread around buildings

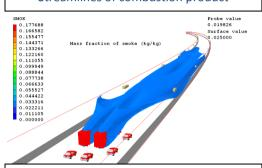


Activation of sprinklers / temperature layer

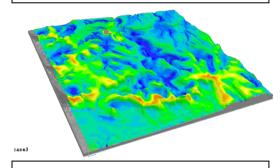




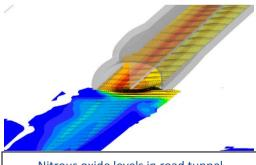





Smoke release from lorry fire in tunnel




Wind velocity over hilly terrain

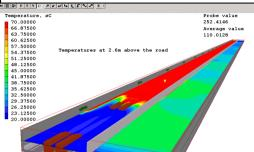


Nitrous oxide levels in road tunnel

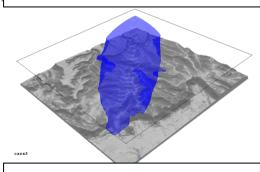


Ventilation of car park

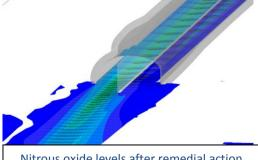




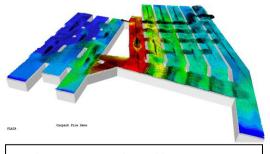
Air temperature from lorry fire in tunnel



Gaseous chlorine release over hilly terrain



Nitrous oxide levels after remedial action



Velocity vectors coloured by temperature